7. Lands 20/20 Briefing


Commission Meeting December 13, 2024

Matthew Trenda Real Estate Services Manager, Wildlife Program

Lisa Coffman Lands 20/20 and Acquisition Funding Coordinator



Why Does WDFW Buy Land? Protecting Land and Water for Wildlife and People



In service to our Mission

RCW 79a.15 – Acquisition of Habitat Conservation and Outdoor Recreation Lands

"It is therefore the policy of the state to acquire as soon as possible the most significant lands for wildlife conservation and outdoor recreation purposes before they are converted to other uses, and to develop existing public recreational land and facilities to meet the needs of present and future generations."

Specifically, to:

- Conserve and restore the diversity of Washington's fish and wildlife species and habitats
- Enhance sustainable wildlife-related outdoor recreation, including fishing, hunting, and wildlife viewing
- Improve management of current WDFW Lands
- Preserve opportunity for continued working lands for agriculture, forestry, and other sectors of the outdoor economy, when and where compatible

The How – Acquisition Principles Protecting Land and Water for Wildlife and People



- Collaborative prioritization.
- Consider all conservation alternatives, including fee title vs. easement.
- Prioritize long-term opportunities for public recreation and access.
- Prioritize long-term ecological value in light of climate change impacts.
- Prioritize acquisitions that create larger contiguous tracts for habitat value and ease of management.
- Consider conservation easements as parcels become more isolated.
- Prioritize ecologically or socially important lands that are at risk for loss in the near term.

Strategic Acquisition Priorities

- Goal 1: Conserve and protect native fish and wildlife
 - Aquatic Habitats, Conserve and protect native fish and wildlife
 - Critical Habitat for Specific Species, Conserve and protect native fish and wildlife
 - Terrestrial Habitats
- Goal 2: Provide sustainable fishing, hunting and other wildlife-related recreational and commercial experiences
- Goal 3: Promote a healthy economy, protect community character, maintain an overall high quality of life, and deliver high quality customer service
- Goal 4: Build an effective and efficient organization by supporting our workforce, improving business processes, and investing in technology

WDFW Strategic Acquisition Priorities.pdf







Questions WDFW Asks (Lands 20/20 Application) Protecting Land and Water for Wildlife and People



- Willing seller
- Fee title/conservation easement
- Compelling goal, conservation value
- Threat/risk
- Climate change risk (infrastructure, species, habitat)
- Planning integration
- Strategic Acquisition Priorities
- Species/Habitat plans
- Recreation value
- Cost of Stewardship/Management
- Weed management needs
- Real Estate due diligence
- Known hazards/risks
- Water rights/fences/culverts, etc.
- Partnerships/local support/outreach



Schedule 2024

Regional Visits – April/May Announcement – May 30 Applications due – July 26 Tech Team – Aug. 22 Funding Team – Sept. 11 EMT – Oct. 2 Tribal Preview – Oct. 10 Tribal Consultation – Oct. 30 – Nov. 27 Public Review – Oct. 30 – Nov. 27 Commission Briefing – Dec. 13 Director Approval

- 21 applications received
- 1 not moving forward. 325 acres
- 20 applications advancing
- 13,749 acres

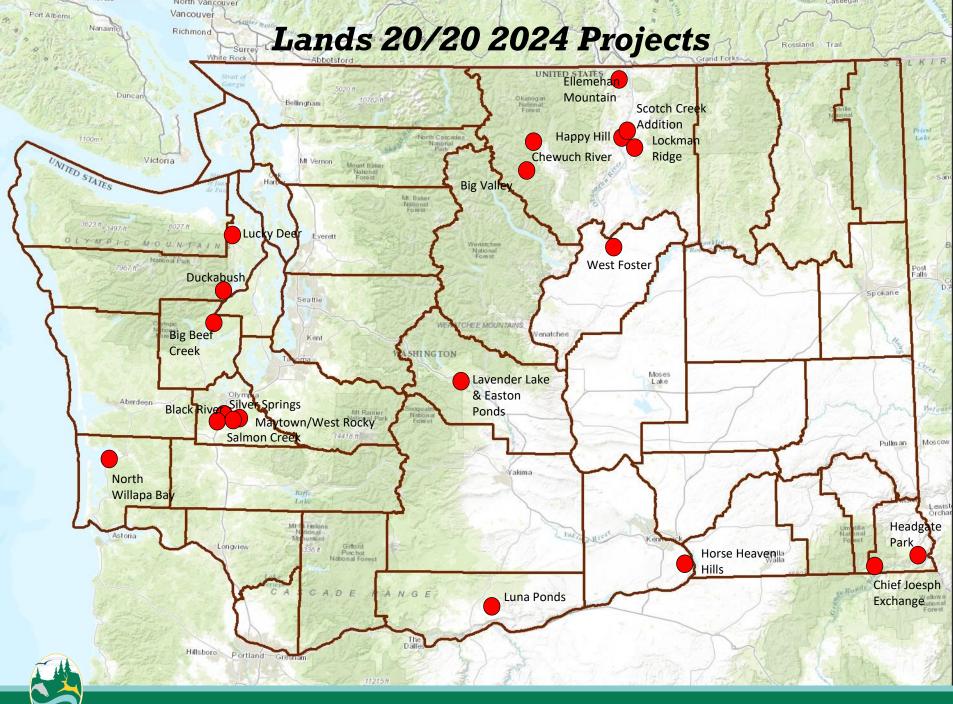
NOTE: this is the annual cycle, true EXEMPTIONS and Expedited Review also occur



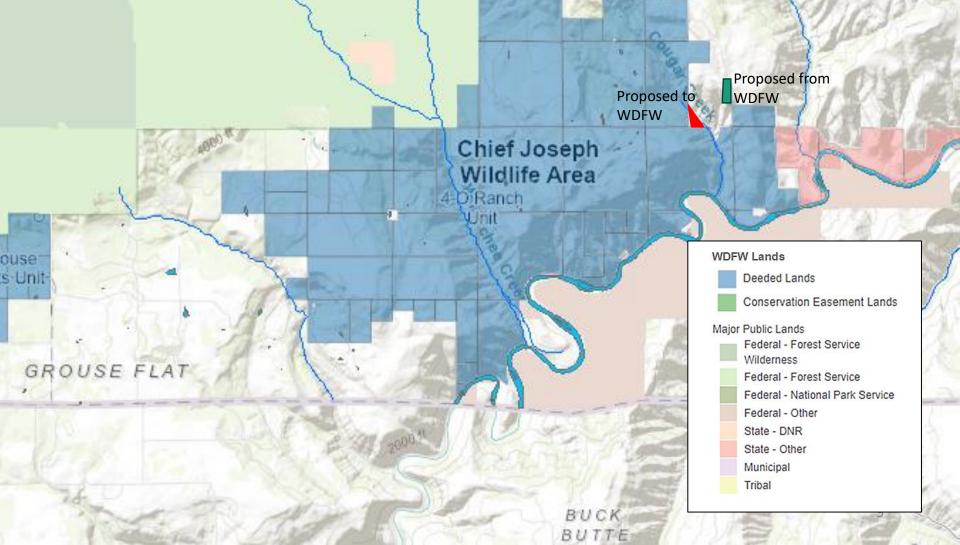


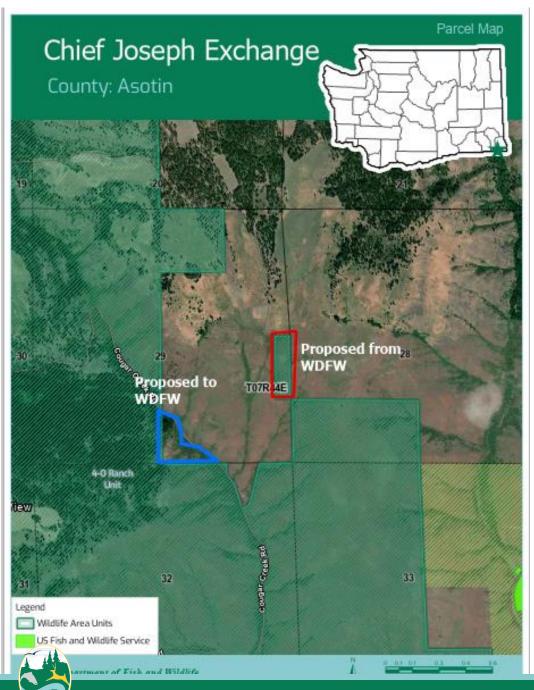







Chief Joseph Exchange, Asotin County





Chief Joseph Exchange, Asotin County

- WDFW Acres 10
- Exchange Acres -13
- 4 O Unit
- Chief Joseph Wildlife Area

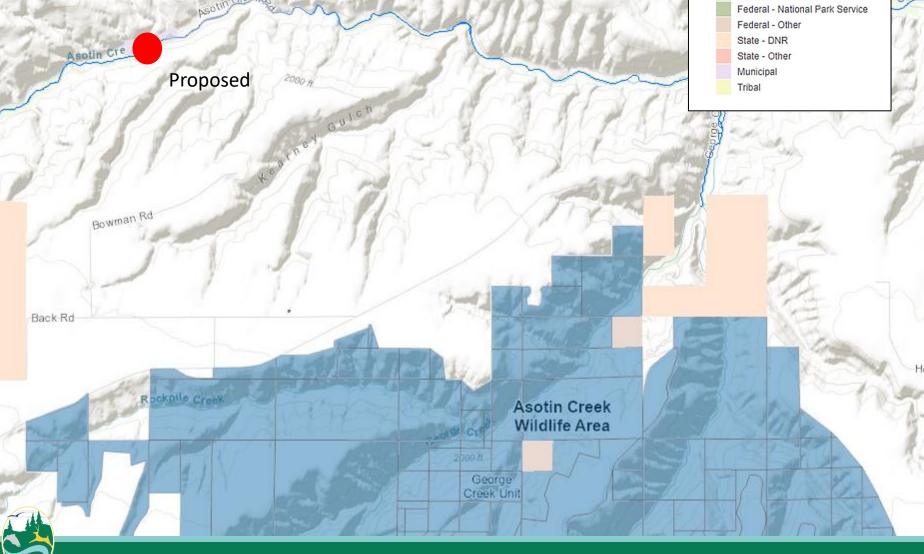




Chief Joseph Exchange, Asotin County

- WDFW property has a spring that exchange landowner uses for livestock
- Exchange owner has 13 acres inside the boundary fence of the WLA
- Simplifies landownership and management
- Habitat: curl leaf mahogany stands, native grassland, Ponderosa pine woodlands
- Species: Elk, mule deer, cougar, big horn sheep, grouse, steelhead
- Recreation: Removes an inaccessible 10acre parcel and provides 13-acre parcel the public can easily access for a variety of activities including hunting and hiking

Headgate Park, Asotin County



WDFW Lands

Major Public Lands

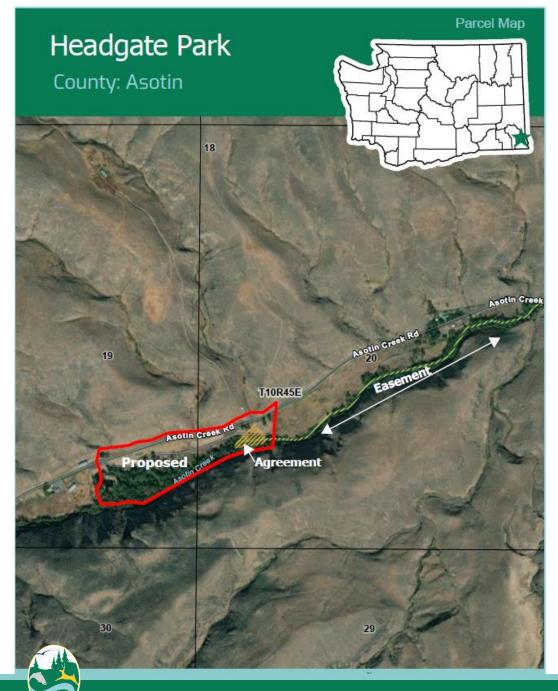
Wilderness

Deeded Lands

Conservation Easement Lands

Federal - Forest Service

Federal - Forest Service



Headgate Park, Asotin County

- 28 Acres
- Water Access Area
- Asotin Creek Wildlife Area

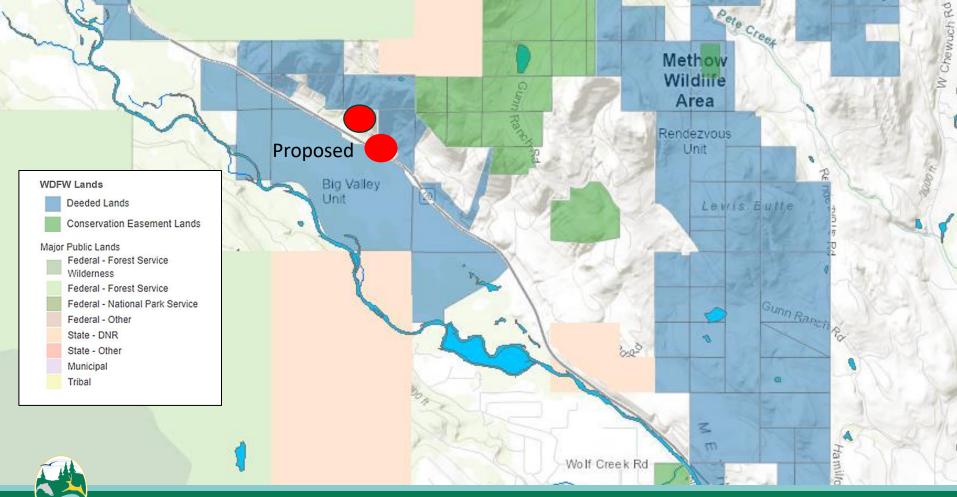




Headgate Park, Asotin County

- Habitat: riparian, grasslands
- Species: steelhead, bull trout, elk
- Recreation: Wildlife viewing, serves as a starting point for hunting and is a popular recreation site for existing fishpond and Asotin Creek

Big Valley Addition, Okanogan County

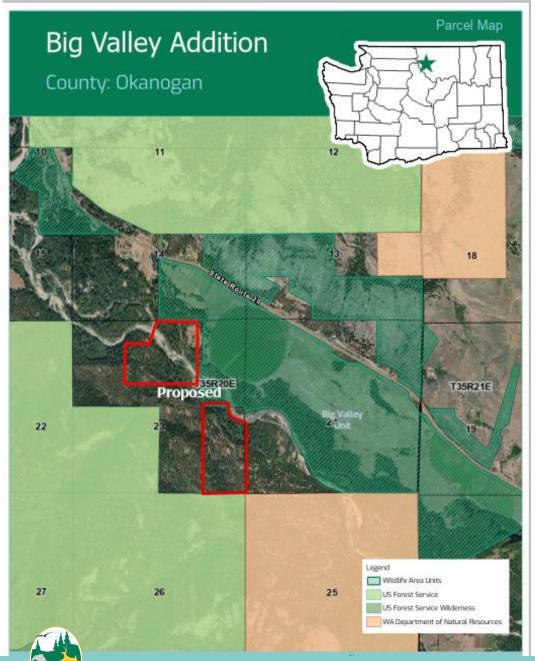


B

Bal

Fiddvers Rd

Ra



Big Valley Addition, Okanogan County

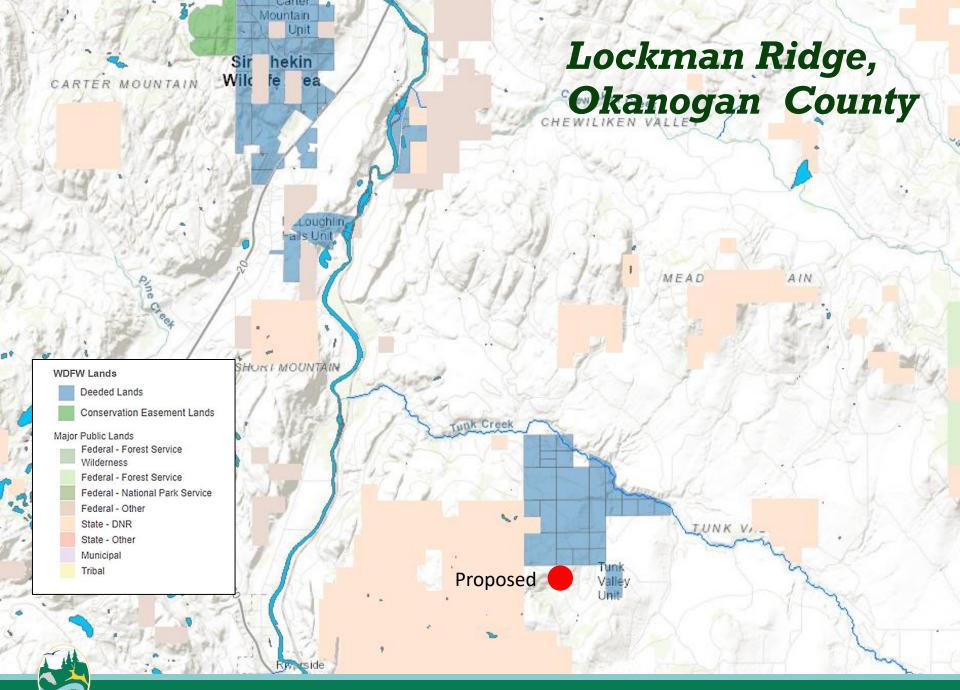
- 142 acres
- Big Valley Unit
- Methow Wildlife Area

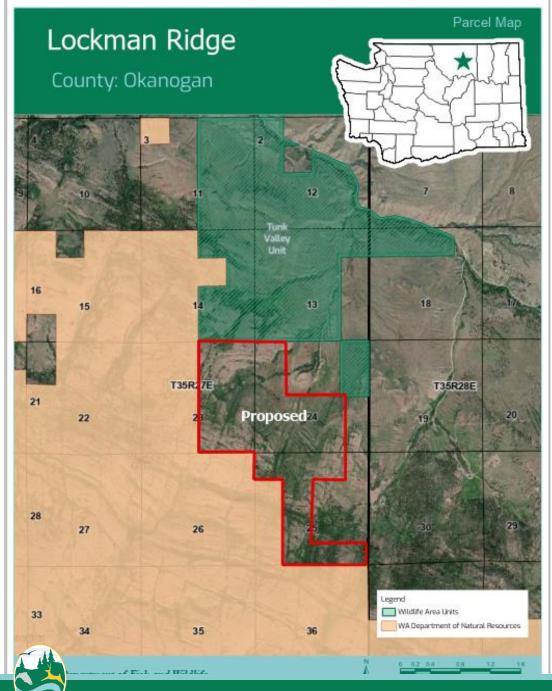




Big Valley Addition Okanogan County

- Habitat: riverine, floodplain, mixed riparian woodlands, and wetlands along the Methow River corridor.
- Species: Upper Columbia spring chinook, bull trout, rainbow trout, western gray squirrel, mule deer, and white-tailed deer
- Recreation: provides ample wildlife appreciation, hunting, fishing, and year-round trail related recreation
- Conservation Partner: Methow Conservancy





Lockman Ridge, Okanogan County

- 960 acres
- Tunk Valley Unit
- Scotch Creek Wildlife Area

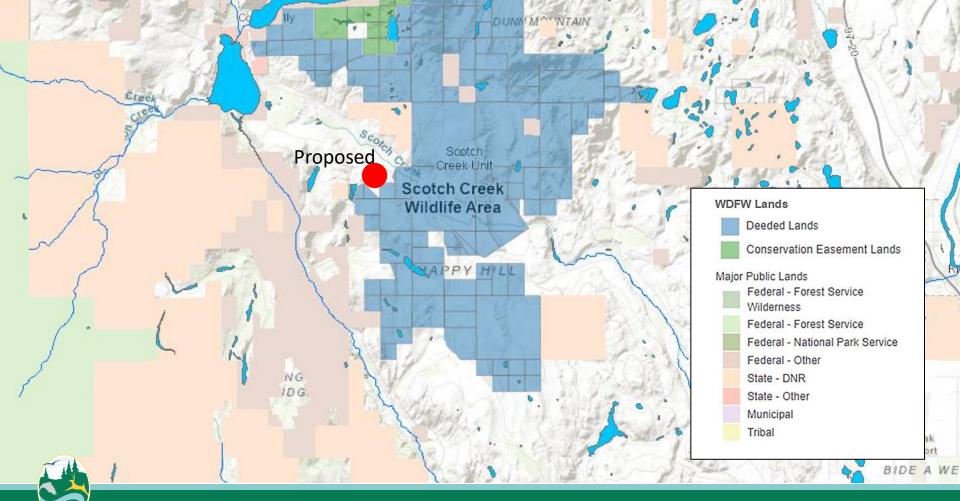




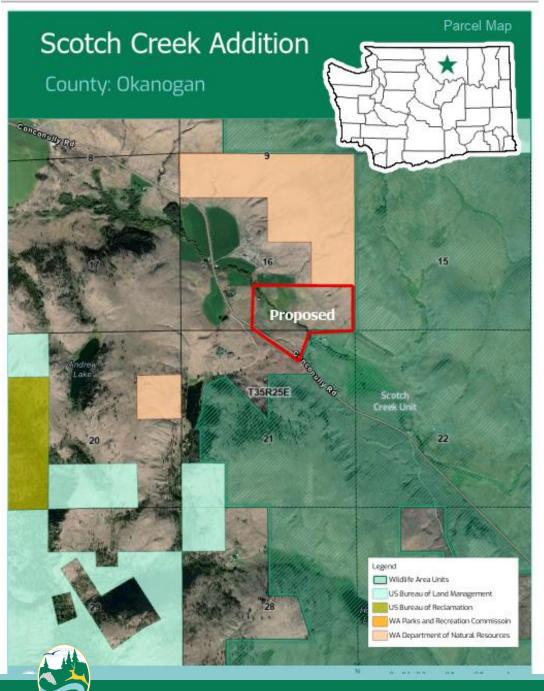
Lockman Ridge, Okanogan County

- Habitat: critical biodiversity corridor comprised of mixed habitats such as shrubsteppe, mixed conifer, and riparian.
- Species: elk and deer, including mule deer winter range, Columbian sharp-tailed grouse, golden eagle
- Recreation: Ample wildlife-related recreation in the forms of hiking, biking, horseback riding, and nature viewing and high-quality hunting opportunities, particularly big game.
- Conservation Partner: Conservation Northwest

Scotch Creek Addition, Okanogan County




Sinlahekin



Scotch Creek Addition, Okanogan County

- 93 acres
- Scotch Creek Unit
- Scotch Creek Wildlife Area

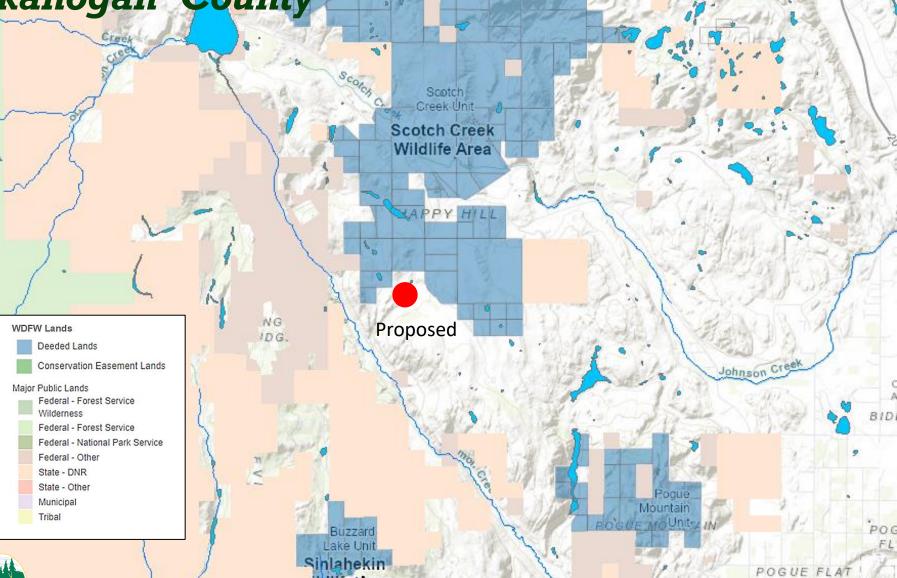




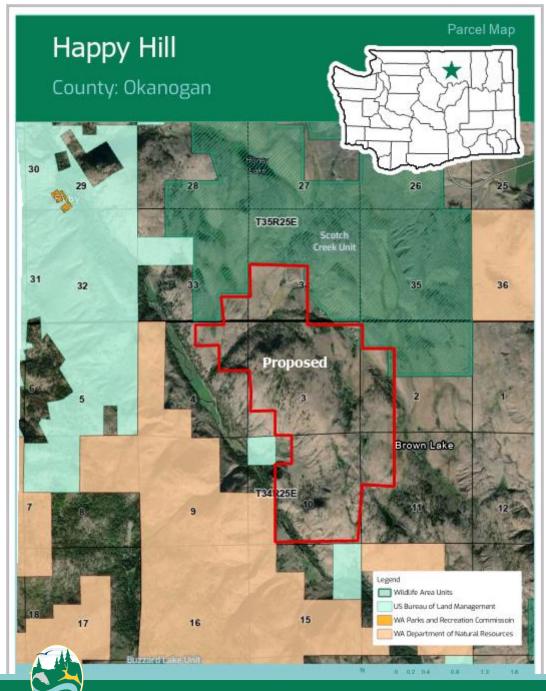
Scotch Creek Addition, Okanogan County

- Habitat: grassland, birch dominated riparian, emergent wetland
- Species: white-tailed deer, mule deer, primary winter forage for State Endangered Columbian sharp-tailed grouse, which actively use these parcels, gray wolf
- Recreation: excellent wildlife viewing and hunting opportunities and will give the public the chance to experience high-quality riparian and riverine habitats

Happy Hill, Okanogan County



DUNN MATINTAIN



Happy Hill, Okanogan County

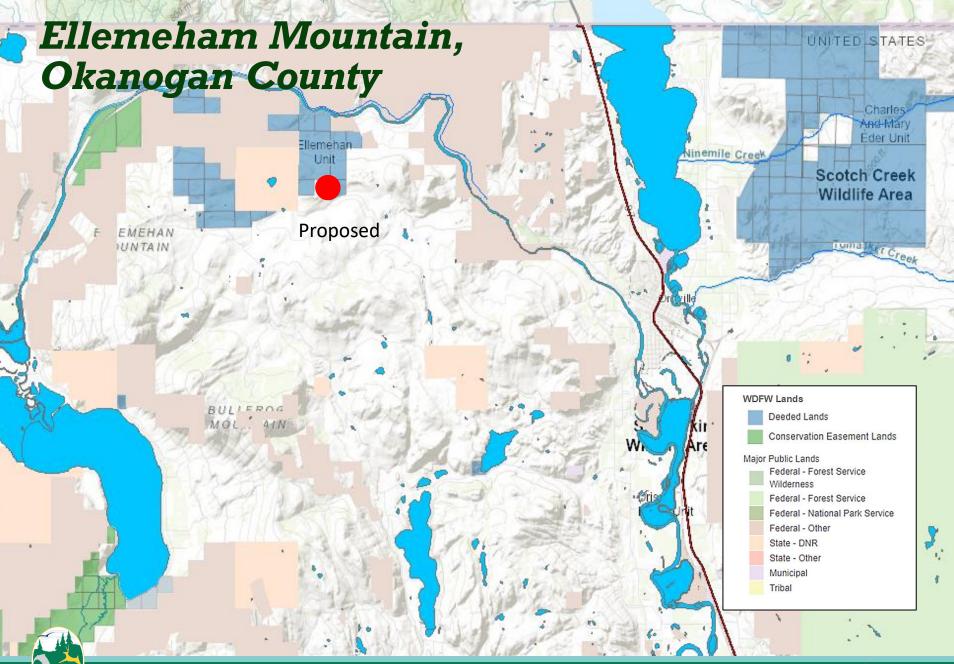
- 1372 acres
- Scotch Creek Unit
- Scotch Creek Wildlife Area





Happy Hill, Okanogan County

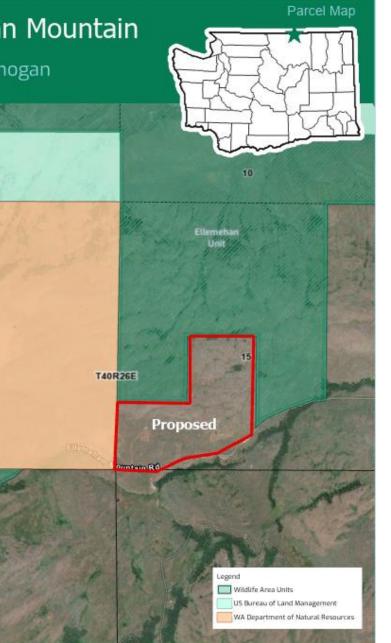
- Habitat: critical shrubsteppe, emergent wetland
- Species: mule deer winter and migratory corridors, supports the recovery of State Endangered Columbian sharp-tailed grouse, gray wolf, and golden eagle
- Recreation: Wildlife viewing, hunting, and edible plant foraging



Ellemehan Mountain

County: Okanogan

16



Ellemeham Mountain, **Okanogan County**

- 109 Acres •
- Ellemeham Unit •
- Scotch Creek • Wildlife Area





Ellemeham Mountain, Okanogan County

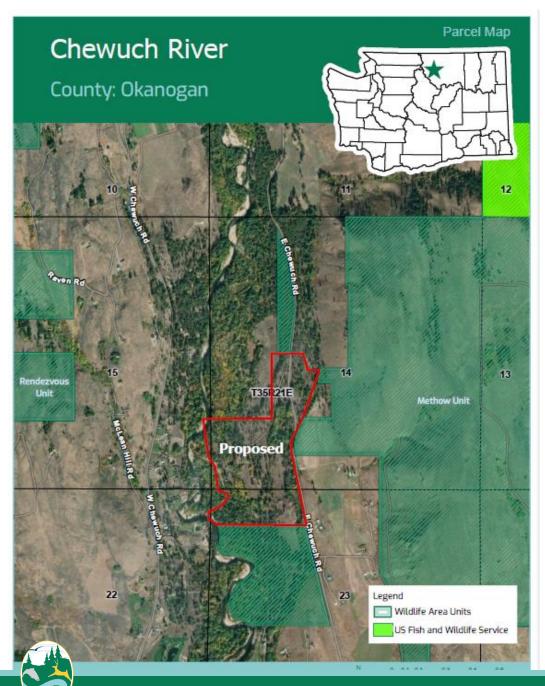
- Improves the management of the Ellemeham Unit and landscape connectivity
- Supports working land with a grazing lease
- Habitat: high quality shrubsteppe, riparian, aspen stands
- Species: mule deer, wolves, golden eagles, Townsend big eared bat
- Recreation: wildlife viewing, hunting opportunities

Chewuch River, Okanogan County

Ra



Taven



Chewuch River, Okanogan County

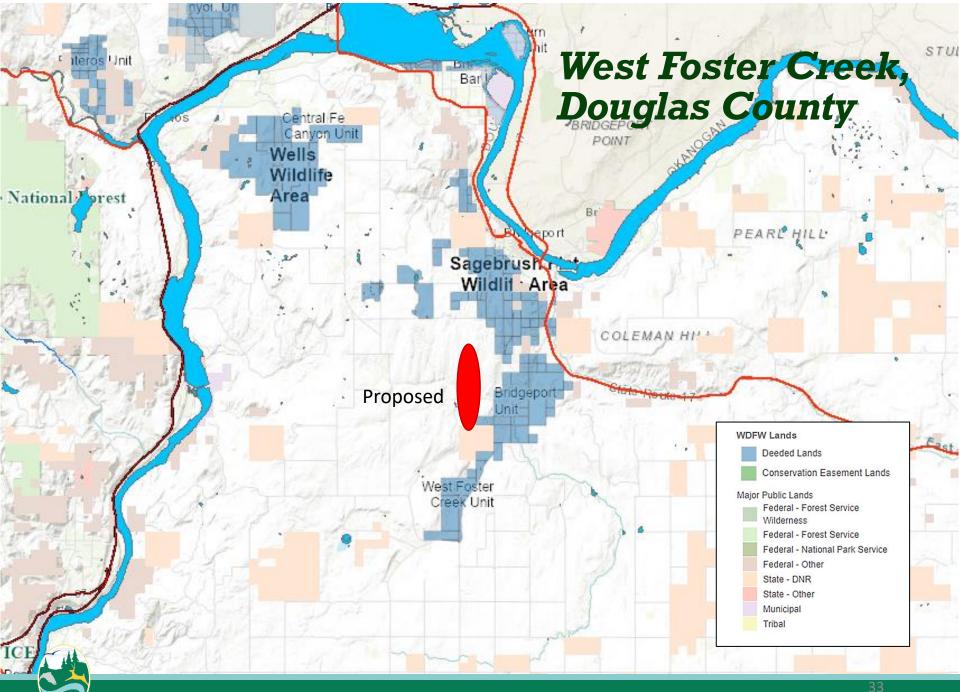
- 90 acres
- Methow Unit
- Methow Wildlife Area

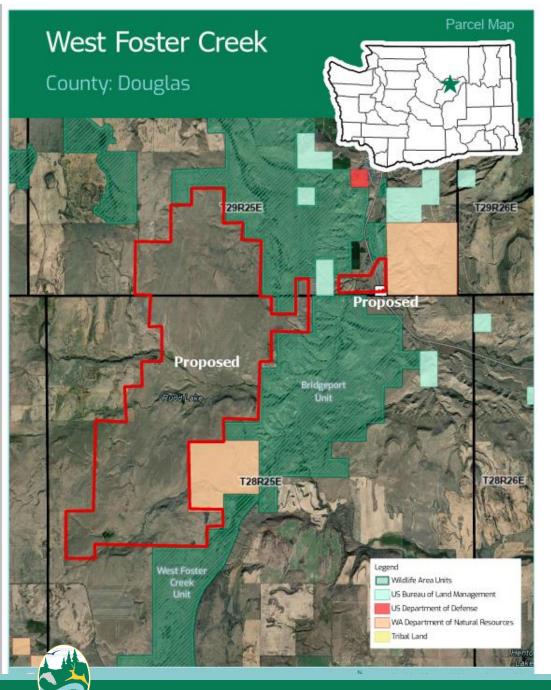




Chewuch River, Okanogan County

- Habitat: forested wetland, riverine floodplain
- Species: mule deer, western gray squirrel, Sandhill crane, bull trout, rainbow trout, Upper Columbia steelhead
- Recreation: wildlife viewing, hunting, fishing
- Conservation Partner: Methow Conservancy





West Foster Creek, Douglas County

- 5,100 acres
- West Foster Creek Unit
- Sagebrush Flat Wildlife

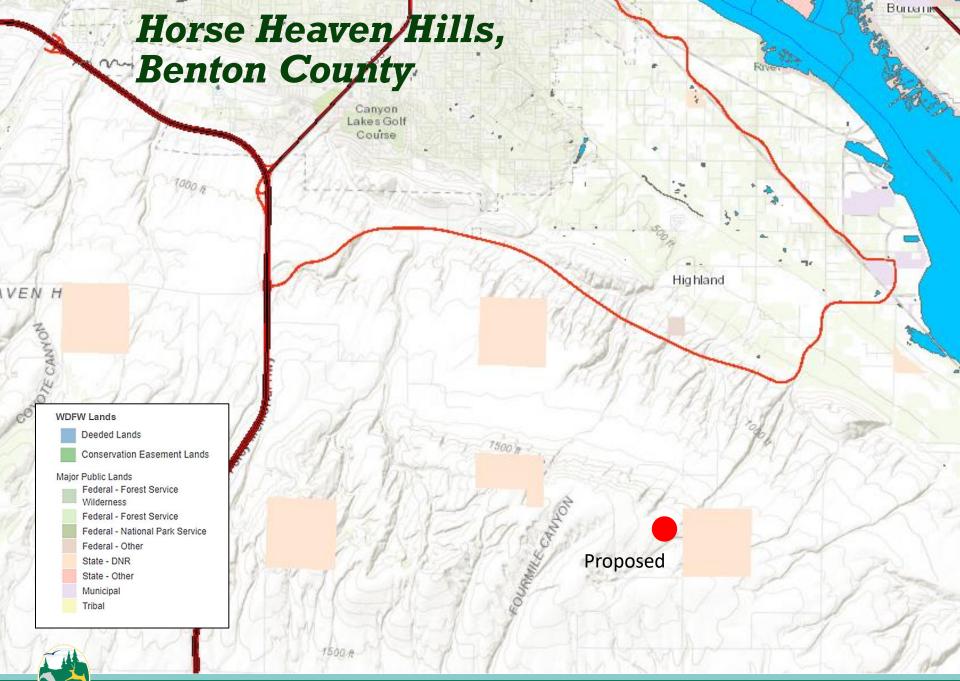
Area

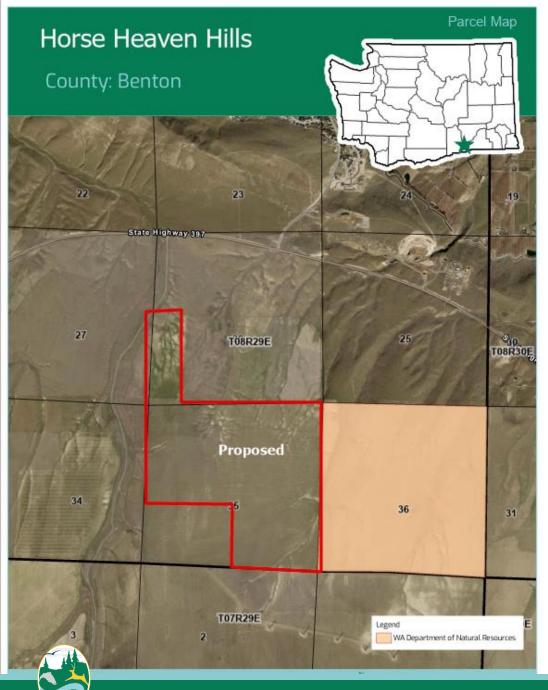




West Foster Creek, Douglas County

- Habitat: steppe & shrubsteppe
- Species: Columbian sharp-tailed grouse, greater sage grouse
- Recreation: wildlife viewing and hunting opportunities






Horse Heaven Hills, Benton County

- 535 acres
- Horse Heaven Hills
 Unit
- Sunnyside-Snake River Wildlife Area





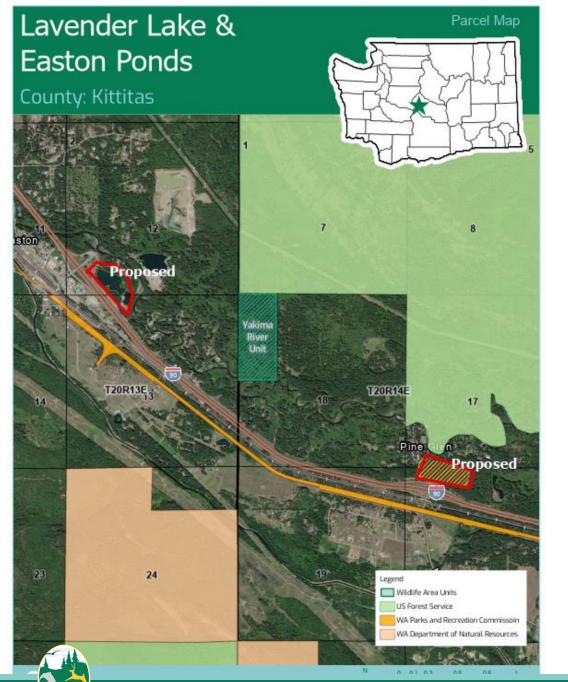
Horse Heaven Hills, Benton County

- Habitat: shrubsteppe
- Species: burrowing owl, ferruginous hawk, American badger, loggerhead shrike, Townsend ground squirrel
- Recreation: hiking, horseback riding, wildlife viewing

Lavender Lake & Easton Ponds, Kittitas County



to Adge



Lavender Lake & Easton Ponds, Kittitas County

- 45 Acres
- Water Access
- Yakima River Unit
- L.T. Murray Wildlife

Area





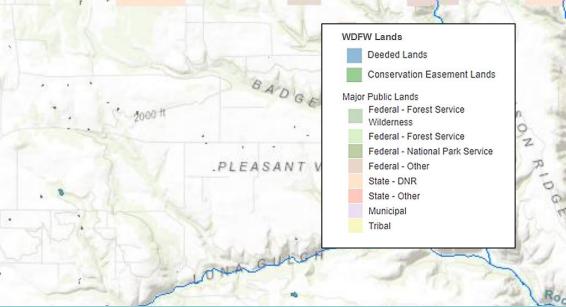
Lavender Lake & Easton Ponds, **Kittitas County**

- Lavender Lake is under • current WDFW management, owned currently by WSDOT
- Habitat: freshwater lake •
- Species: rainbow trout •
- Recreation: popular • fishing areas

Luna Ponds, Klickitat County

MUNSON RAIRIE

9105.94



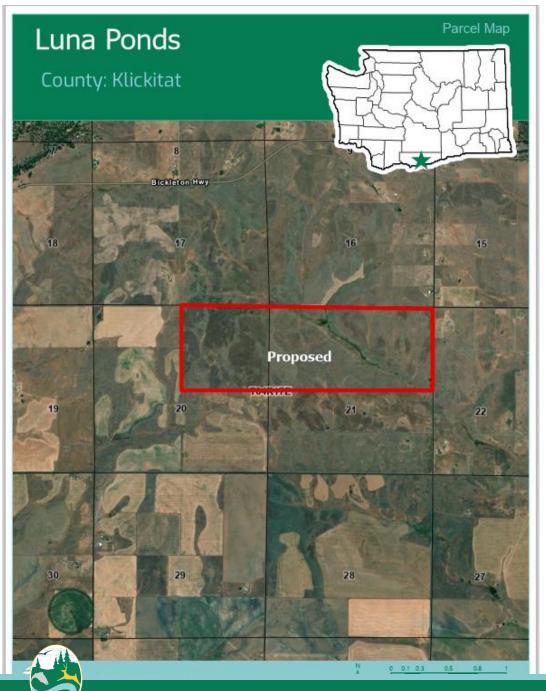
Simcoe Mountains Unit



2000 ft

Proposed

Greek



Luna Ponds, Klickitat County

- 480 Acres
- Simcoe Unit
- Klickitat Wildlife Area

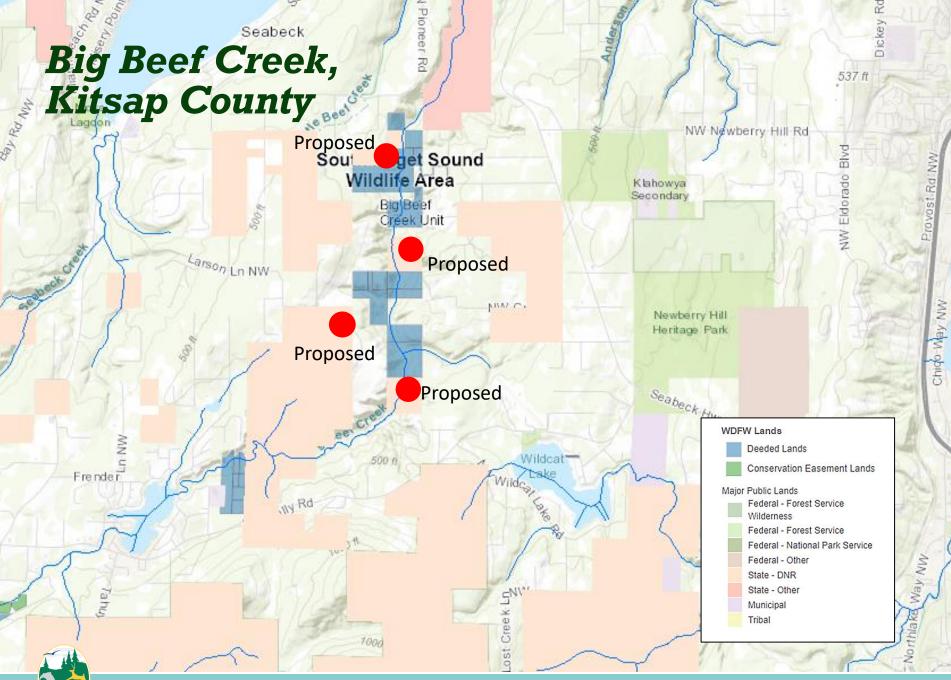


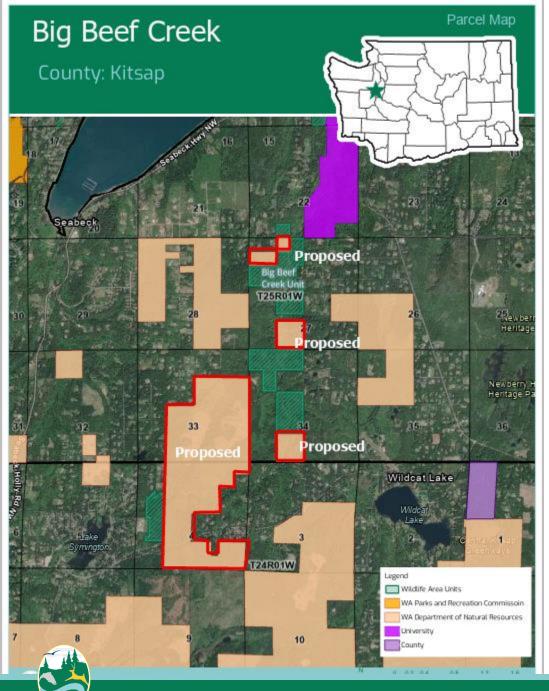


Luna Ponds, Klickitat County

- Habitat: Columbia basin foothill & canyon dry basin grassland, intermountain basin big sagebrush steppe
- Species: mule deer winter range, pheasant, waterfowl, western fence lizard
- Recreation: wildlife viewing, hunting, hiking, horseback riding








Big Beef Creek, Kitsap County

- 451 acres
- Big Beef Creek Unit
- North Olympic Wildlife Area
- Owned by DNR, possible Trust Land Transfer





Big Beef Creek, Kitsap County

- Habitat: in-stream, floodplain, wetland, and riparian
- Species: waterfowl, blue heron, bald eagle, osprey, and pileated woodpecker, and a management buffer for spotted owl
- Recreation: wildlife viewing, hunting, fishing

Duckabush, Jefferson County

At

Đi

UNI

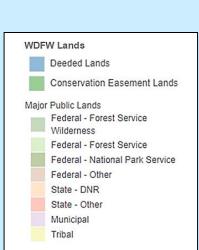
Proposed

North Olympic Wildlife Area

Blac

Duck bush R

a Creek

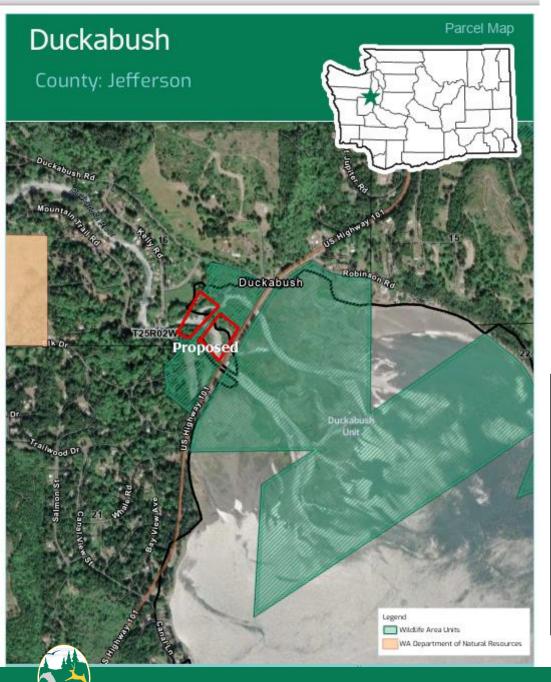


When Highw

South Puget Sound

Outre DI

stave as



Duckabush, Jefferson County

- 6.3 Acres
- Duckabush Unit
- North Olympic Wildlife Area



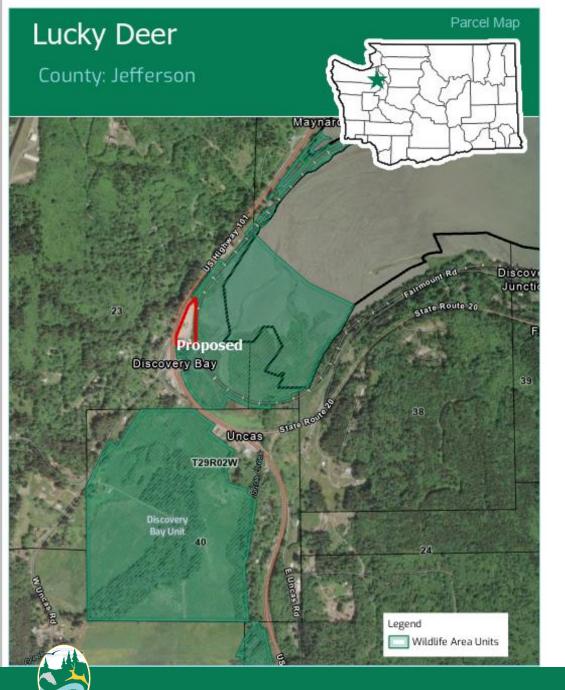




Duckabush, Jefferson County

- Habitat: natural nearshore habitat – integral part of Duckabush Restoration project
- Species: summer chum and Puget Sound Chinook—both ESAlisted species—Puget Sound steelhead, hard shell clams, waterfowl concentrations
- Recreation: wildlife viewing, shell fishing, hunting
- Conservation Partners: Hood Canal Salmon Enhancement





Lucky Deer, Jefferson County

- .29 acres
- Discovery Bay unit
- North Olympic Wildlife Area
- Inholding



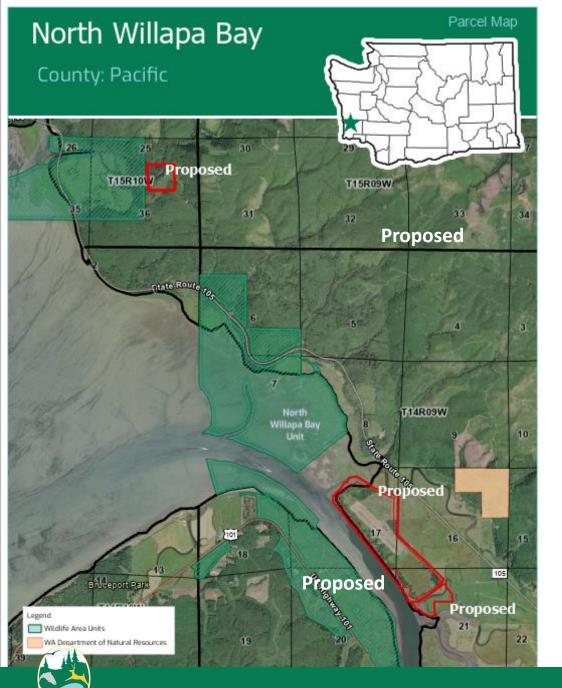


Lucky Deer, Jefferson County

- Habitat: tidal flats, mud marsh, and low riparian forest
- Species: summer chum, coho, and Puget Sound winter steelhead
- Recreation: Olympic Discovery Trail very near the property, wildlife viewing.
- Conservation Partners: Jefferson Land Trust, North Olympic Salmon Coalition







North Willapa Bay, Pacific County

- 75 acres
- North Willapa Bay Unit
- Johns River Wildlife Area
- Three properties

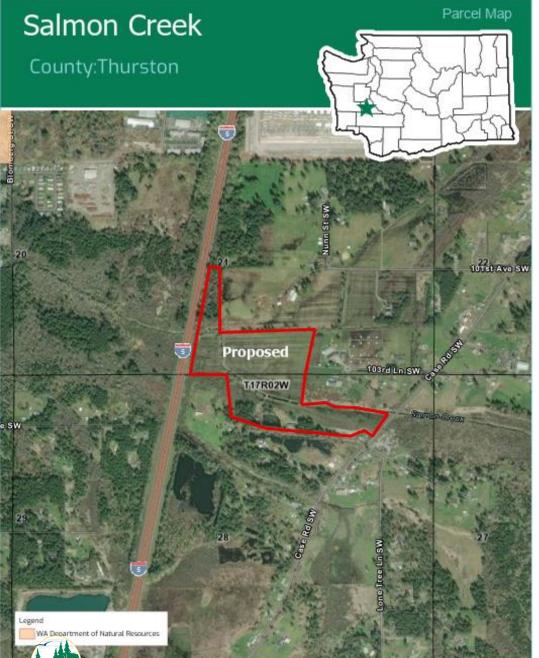




North Willapa Bay, Pacific County

- Habitat: wetland, riparian, and shoreline forest
- Species: marbled murrelet, North American green sturgeon, dusky Canada goose, winter steelhead, waterfowl
- Recreation: wildlife viewing, hunting, fishing, hiking





Salmon Creek, Thurston County

- 44 Acres
- Salmon Creek
- Scatter Creek Wildlife Area

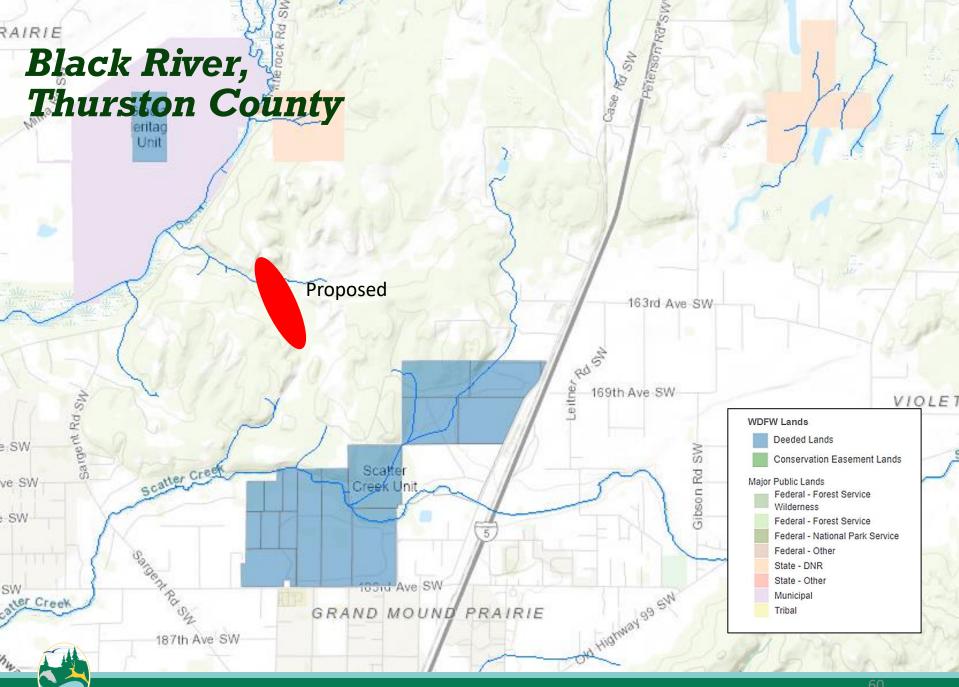


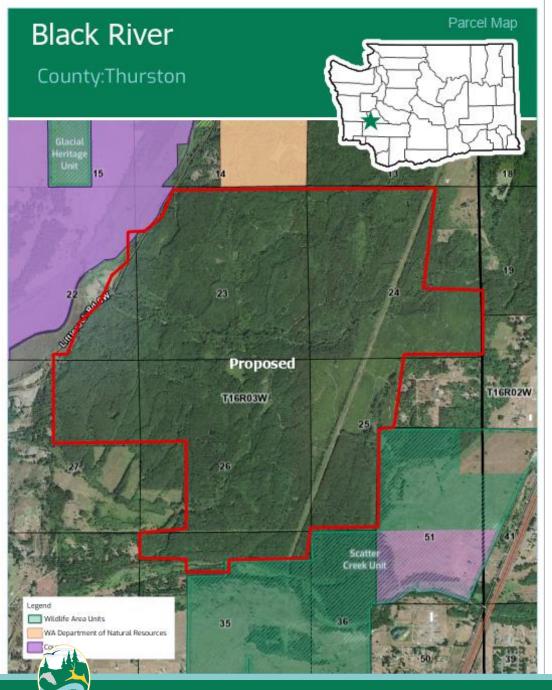




Salmon Creek, Thurston County

- Habitat: reed canary grass, freshwater wetlands, riparian
- Species: Oregon spotted frog, Olympic mudminnow, Cope's giant salamander, hoary and silver haired bat
- Recreation: wildlife viewing, bird watching
- Conservation Partners: USFWS, Aquatic Species Restoration Plan





Black River, Thurston County

- 2,382 acres
- Scatter Creek Vicinity
- Pass Thru to partner
- Possible area to support future wildlife crossing over I-5



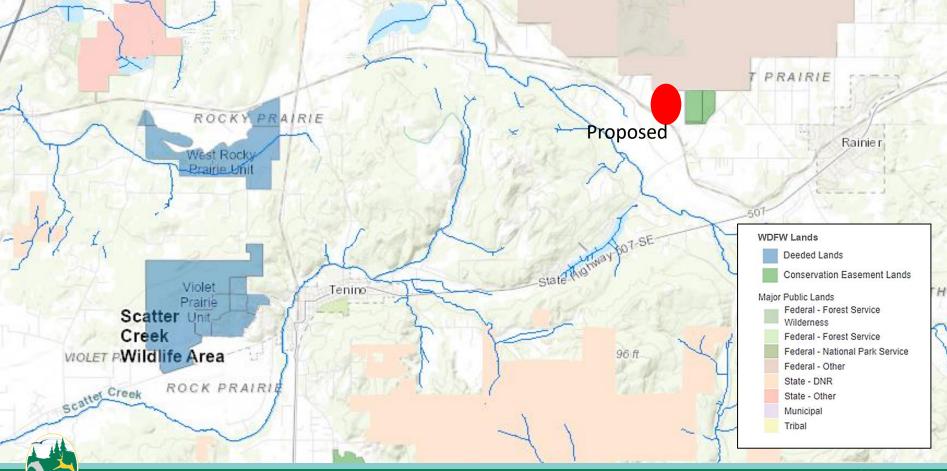


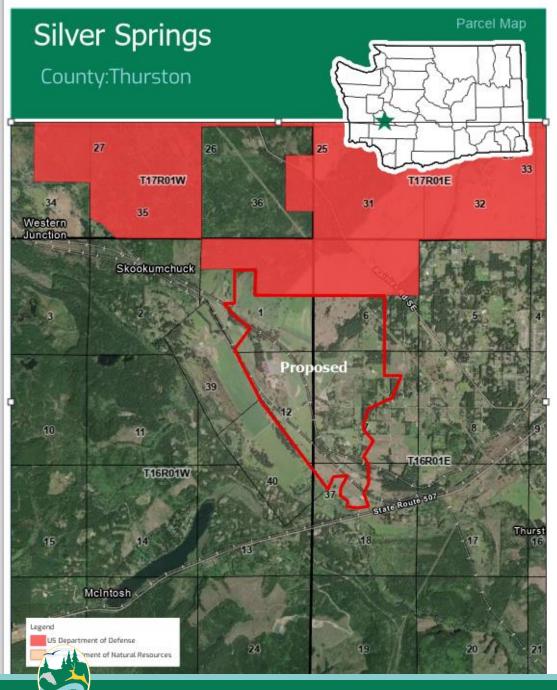
Black River, Thurston County

- Creates the largest wildlife corridor region between Black River riparian, Scatter Creek Wildlife Area, Capital Forest, and the Glacial Heritage Preserve
- Habitat: conifer forest
- Species: elk, Columbian black-tailed deer, coho, Townsend big eared bat, coastal cutthroat
- Recreation: this conservation easement will not include recreation

Silver Springs, Thurston County

13





Silver Springs, Thurston County

- 1,100 Acres
- Scatter Creek Unit
- Scatter Creek Wildlife Area
- Conservation Partner: Joint Base Lewis McChord and Thurston County



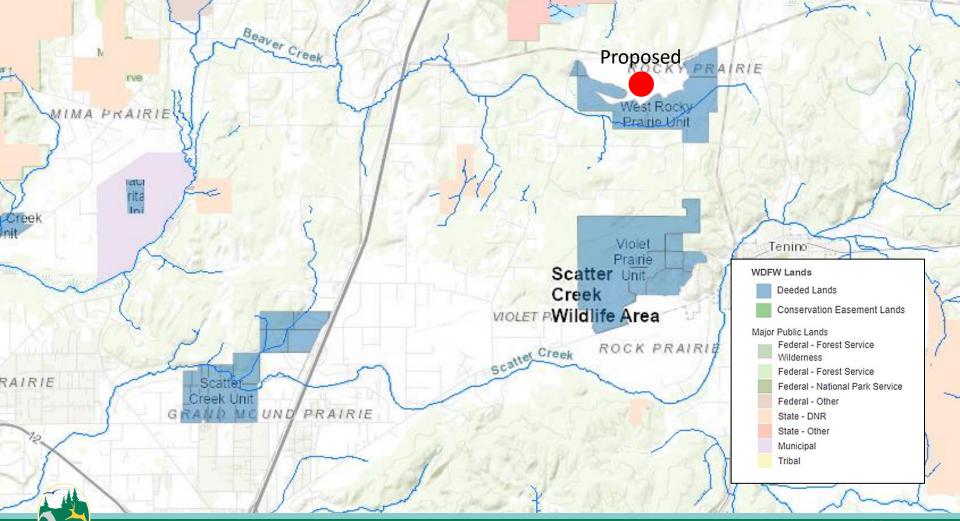


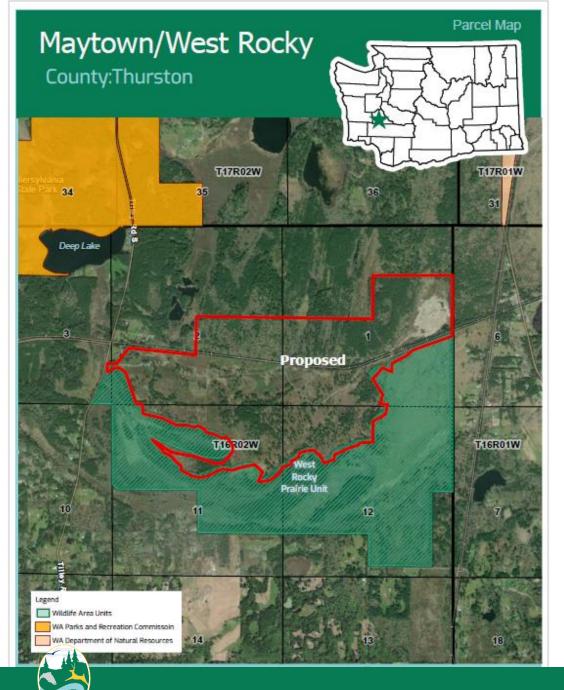
Silver Springs, Thurston County

- Habitat: prairie mosaic, Oregon white oak, wetland, and mima mounds
- Adjacent to JBLM ownership
- Species: Mazama pocket gopher, Taylor's checkerspot butterfly, Oregon vesper sparrow, streaked horned lark
- Recreation: wildlife viewing, fishing, hunting, hiking

Salmon Creek Maytown/West Rocky **Prairie, Thurston County**

Wild






Maytown/West Rocky Prairie, Thurston County

- 743 acres
- West Rocky Prairie Unit
- Scatter Creek Wildlife Area





Maytown/West Rocky Prairie, Thurston County

- Habitat: Prairie oak woodland, stream, prairie mosaic, wetland
- Species: Taylor's checkerspot butterfly, federally threatened and state endangered streaked horned lark, state endangered Oregon vesper sparrow, state endangered western gray squirrel, Mardon skipper butterfly, and numerous endemic prairie butterfly species
- Recreation: wildlife viewing, hiking, hunting
- Conservation partners: Joint Base Lewis McChord, USFWS, Sentinel Landscape Partnership

PUBLIC REVIEW Comments

10/30/2024 - 11/27/2024

- 117 comments received
- 112 positive, 5 negative comments
- Some projects had general questions or suggestions of properties to include

Support from organizations:

- Black Hills Audubon Society
- Legacy Forest Defense Coalition
- Lower Columbia Basin Audubon Society
- SCI First For Hunters
- Audubon Washington
- Friends of West Rocky Prairie

Opposition from organizations:

Douglas County Cattleman's











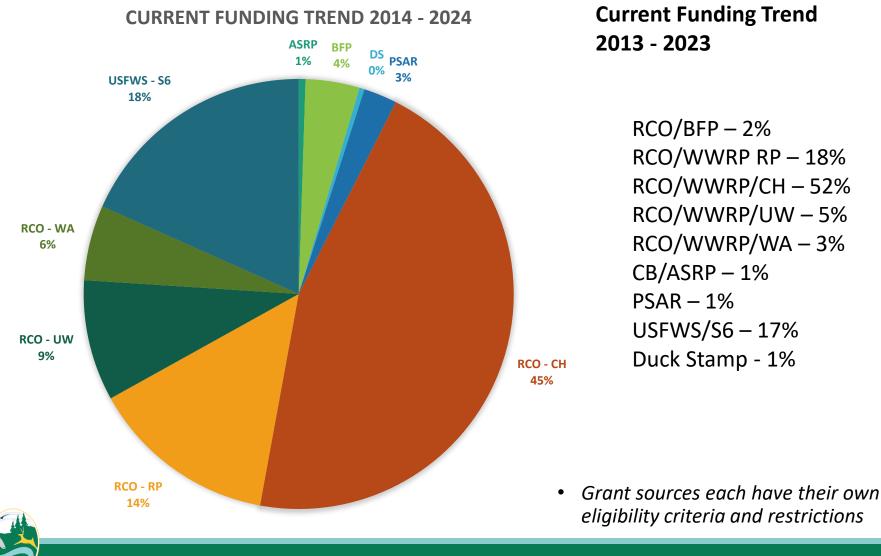




Questions

No and States

Acquisition Funding Sources



Department of Fish and Wildlife